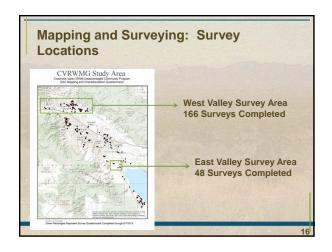


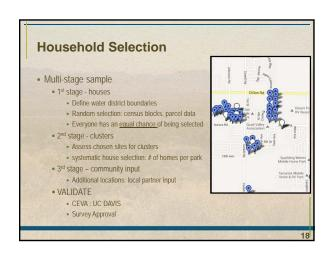
Mapping and Surveying: Content

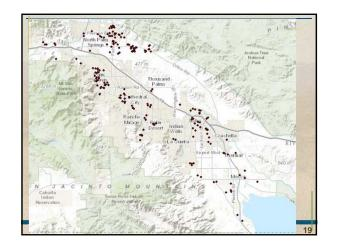
- Questionnaire Objectives:
- Define community
- "Self-report" data: occurrences of problems
- Regions of problems
- Survey and observation topics:
- General information
- Water Quality
- Wastewater
- Flood Control

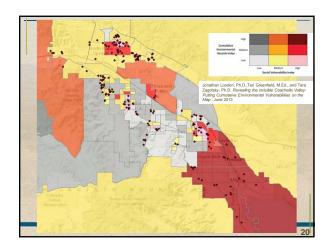


Mapping and Surveying: Approach


Survey questions developed
Selection of survey sites
Random selection throughout the Valley
Including incorporated and unincorporated areas
Surveying in the field
Training of promotores, students, and volunteers
Revisions to survey
Progress to date











Community Mapping: Objectives

Identify water, wastewater or flood control resources and challenges
Identify any missing resources
Physical
Technical Assistance
Group presentations











Agenda

Welcome and Introductions
Background and Purpose of DAC Outreach Program
DAC Mapping and Surveying Approach
Community Mapping Exercise
Information Collected through the DAC Surveys
Project Development Exercise
Ouestions and Comments
Next Steps



